

Where and how best invest into Green Infrastructure? Regional Green Infrastructure Strategy & Action Plan:

Thayatal National Park (Lower Austria)

DESCRIPTION OF THE AREA

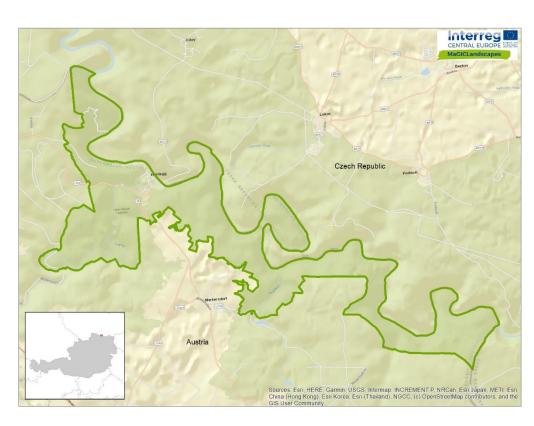


Thayatal National Park

- Lower Austria (NUTS II AT12) Austria
- Main GI:
 Mixed deciduous forests



Main needs for GI: Structural diversity, Habitat network



MaGICLandscapes Final Conference 6th October 2020







GREEN INFRASTRUCTURE STRATEGY

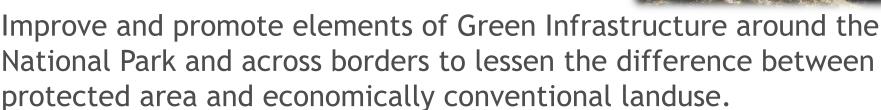


Thayatal National Park

Every issues identified in Thayatal National Park

In order to fulfill the main task of a National Park, the protection and promotion of biodiversity, the area must be well connected and cannot be treated as an isolated island. Elements of GI improve the connection and provide a higher structural diversity.















ACTIONS TO MEET THE STRATEGIC AIMS



Thayatal National Park

- Specific actions planned to fulfil the aims of the strategy:
- Communication activities with the public
- Meadows and dry grassland management
- Environmental education and recreation
- Display garden in the National Park
- Habitat networking

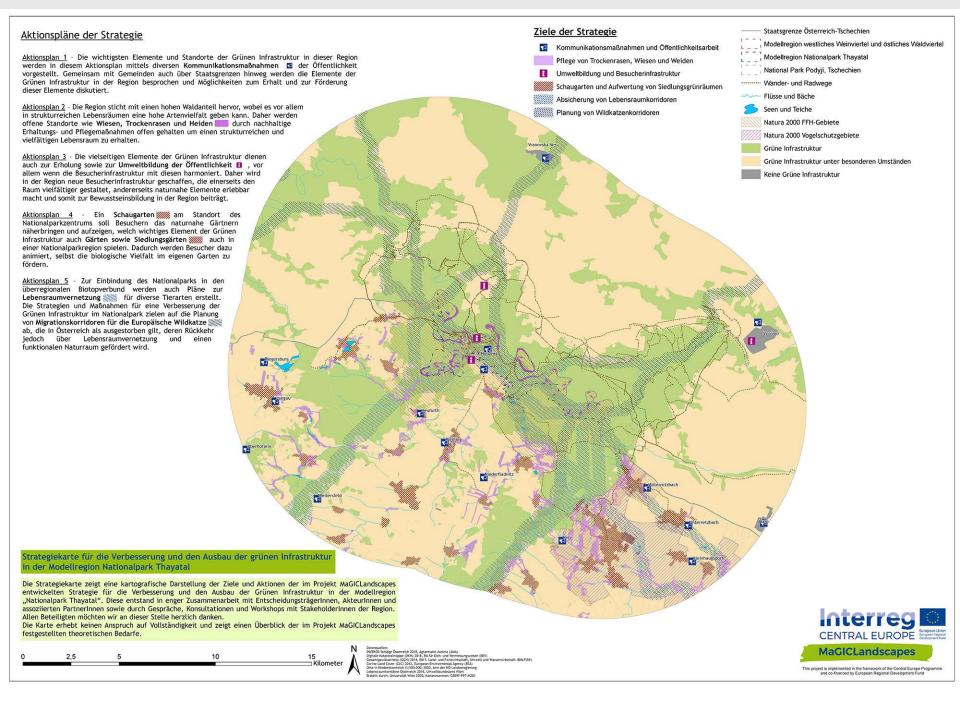












BENEFITS & ACTORS



Main GI benefits addressed by the strategy and actions Structural diversity, Habitat networking, Recreation, Education

Outlook: Strategy implementation - main actors & stakeholders Nationalpark Thayatal, local municipalities, local authorities,

private landowners

Contact David Freudl, MA david.freudl@np-thayatal.at









